

Léane Chemineau - leane.chemineau@ofb.gouv.fr, Eva Sahores - eva.sahores@ofb.gouv.fr



1000%

of Posidonia meadows preserved by 2030















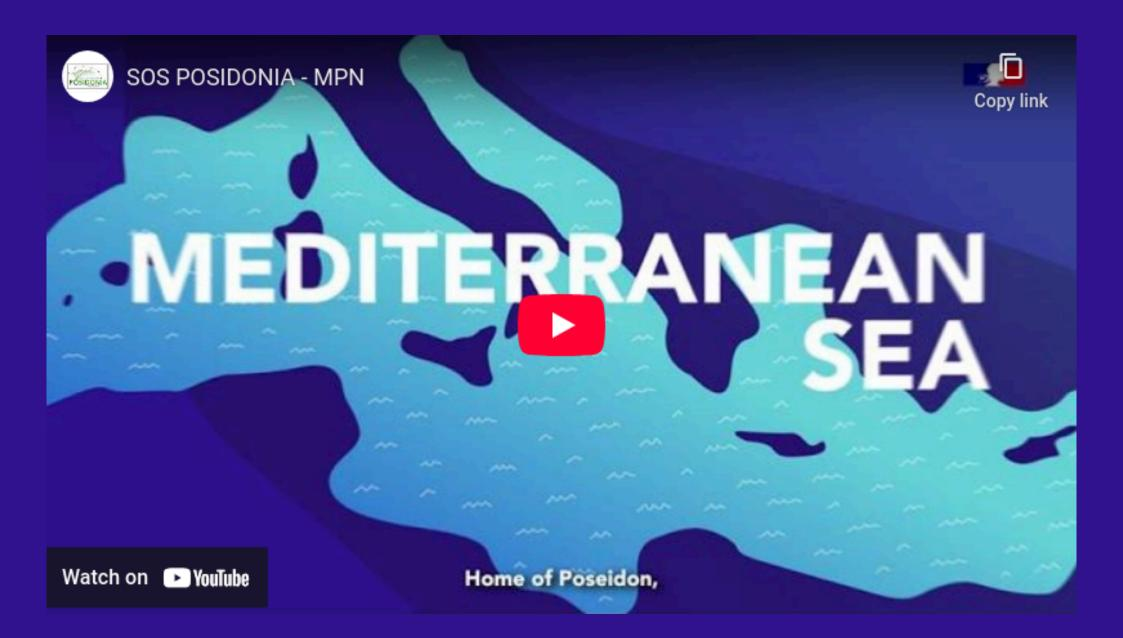















GLOBAL FRAMEWORK FOR THE PROTECTION OF POSIDONIA MEADOWS


Law protection

Details



Berne Convention 1886 (19/09/1979)

Annex II: Species requiring protection.



UN (i)
environment
programme

Modifermanan
Action Plan
Bucchos
Convention

SPA / RAC

The Modifermanan
Successive
SPA / RAC

Barcelona Convention 1976 ASP/DB PROTOCOL

Annex II: List of endangered or threatened species.



Habitats directive 1992 (DHFF/92/CEE)

Annex 1: Priority habitat "Posidonia meadows", priority habitat as Community of Interest, designation of Special Areas of Conservation (SAC).



Marine Strategy Framework Directive (MSFD, 2008/56/EC)

Benthic habitats, including Posidonia meadows, are mentioned in descriptor D1 "Biodiversity" and D6 "Seabed integrity".

















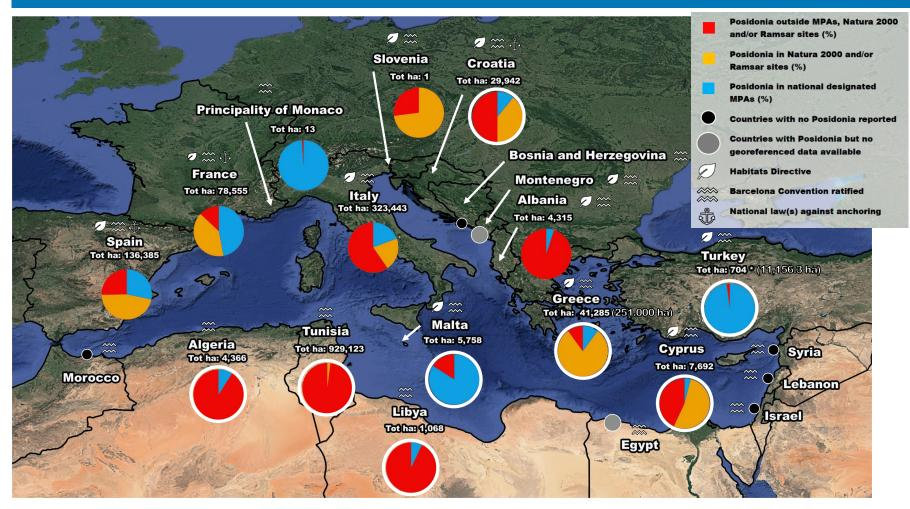








DISTRIBUTION AND PROTECTION STATUS OF POSIDONIA MEADOWS OF MEDITERRANEAN COUNTRIES



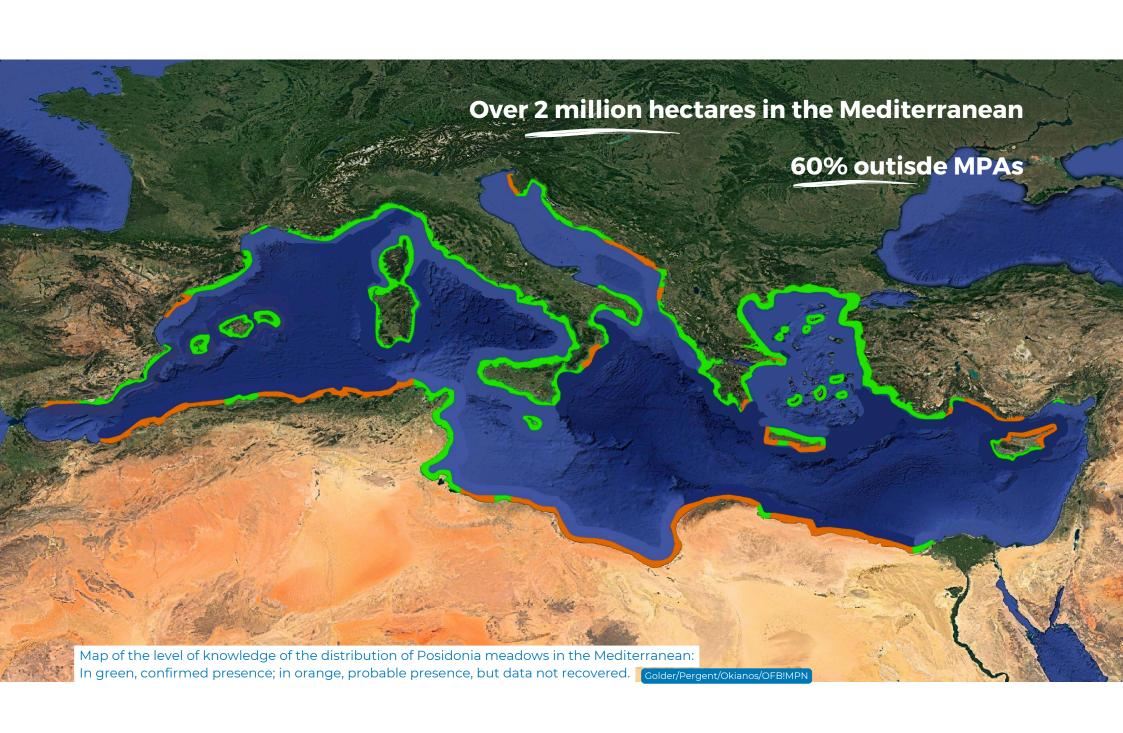
^{*} The total coverage of Posidonia meadows in Turkey is known to be underestimated. Since the extent of such meadows is probably mainly studied inside the MPAs, so the calculated percentage may result distorted. Countries with a white circle around the pie chart have incomplete and/or not updated cartographies of Posidonia meadows distribution.

Tot ha: estimated available data of mapped Posidonia surface in each country. In brackets (): estimated Posidonia coverage based on other bibliographic information (geographical data not available).

All the coverage data of Posidonia have been calculated using ESRI ArcGIS© and were provided by Telesca et al. (2015) and overlapped with Marine Protected Areas provided by MedPAN & SPA/RAC (2021). Updated coverage data of Posidonia were retrieved for Corsica (EqEL – UCPP & GIS Posidonie), Cyprus (Pergent-Martini et al., 2013)

16 Countries out of 21 have Posidonia in their territorial waters. Apart from the Balearic Islands (Spain), Croatia, France and Turkey, there are no regulations specifically on anchoring on Posidonia meadows but all the Countries with Posidonia oceanica have regulations concerning the species protection in general. In addition, all the 16 Countries have signed at least one international convention that protects Posidonia (Barcelona Convention and/or Bern Convention) and have ratified at least one of them. Finally, besides the EU Member States also other three Countries have adopted the Habitats Directive.







A MULTI-STAKEHOLDER MEDITERRANEAN NETWORK FOR THE PRESERVATION OF POSIDONIA



MEMBERS OF THE COORDINATION TASK FORCE













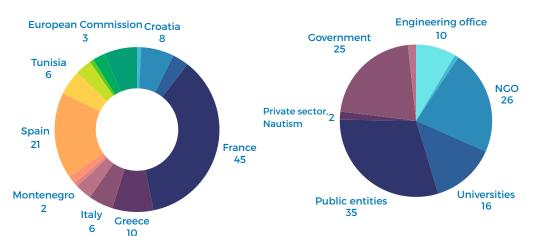






DISTRIBUTION OF MEMBERS BY COUNTRY AND SECTOR

The MPN has 153 members from 11 countries in the Mediterranean basin.



A ROADMAP FOCUSED ON

- 1. KNOWLEDGE
- 2. **INNOVATION HUB**
- 3. OPERATIONAL REGULATORY FRAMEWORK
- **4.STAKEHOLDER ENGAGEMENT**
- **5. CAPACITY-BUILDING HUB**
- **6. MANAGEMENT MEASURES AND PILOT SITES**
- 7. COMMUNITY DEVELOPMENT, RAISING AWARENESS

A NETWORK LAUNCHED IN 2019

MPN SEMINAR

4- 9 May, 2025 at Iberostar Hammamet, Tunisia





7 - 8 June, 2025 at Monaco's Forum Grimaldi



UNOC2025

9 - 13 June, 2025 in Nice



ESRA WORKSHOP

8-10 April, 2025 at Arcachon



COP23 PORTOROŽ 2023

DONORS MEETING

2 April, Majorca



MONACO OCEAN WEEK 16 March, Monaco

COP23 **SLOVENIE**

8 December, Slovenia

BLUE CARBON SEMINAR

November 2023, Marseille, France. International seminar on Blue Carbon financing



EUROPEAN PARLIAMENT BRUSSELS

March 2023 in Brussels, Belgium.

2023



IMPAC5

February 2023 Vancouver, Canada. International Congress of Marine Protected Area

MEDITERRANEAN WORLDS

February 2022 in Marseille,



ONE OCEAN SUMMIT

February 2022 in Brest, France.

First international summit dedicated to ocean preservation.



2021

LIFESEPOSSO

March 2022 in Rome, Italy.

SEPOSSO Life project.

SASPAS

June 2022, Split, Croatia.

Conference on Posidonia as part of the "Safe Anchoring and Seagrass Portection in the Adriatic Sea" conference

MPA FORUM

December 2 21 in Monaco. Marine

2022

FORMENTERA WORKSHOP

September 2021 in Formentera, Balearic Islands. Initial Structuring of the MPN

THE MPN IS BORN

2020

monthly meetings, the "Posidonia community" has evolved into the Mediterranean Posidonia Network.

ANCHORS AWAYS

2019

November 2019 marked the birth of a "Posidonia community" following held in Athens as part of the EU-





MEDITERRANEAN POSIDONIA NETWORK - ACTION PLAN



Knowledge

Increase knowledge of distribution and focus mapping especially on areas where measures are most needed for the management of boat anchoring activity.

Spread in all the Mediterranean countries the best practices already existing in some Countries.

(e.g., eco-mooring systems, measures preventing anchoring on Posidonia meadows, tools indicating the presence of Posidonia meadows to sea users: nautical charts showing seagrasses, webapps, etc.).

Operational regulatory

framework

Communication

Development and enforcement of regulations protecting Posidonia meadows.

Implementation of legislation against anchoring on Posidonia meadows.

Support for departments responsible for the regulations governing the anchoring of vessels over 24 metres in France.

Increase of the extension of Posidonia meadows included within MPAs and/or other area-based management tools. (currently 1,167,958 ha corresponding to the 75% of the Mediterranean Posidonia coverage are out of MPAs and other form of area management e.g., Natura 2000).

Enforce the no-trawling ban in the seagrass beds.

Implementation of the ERC approach (avoid, reduce, compensate) for all development projects.

100%

of Posidonia meadows preserved by 2030

Raising awareness on the Posidonia meadows anchoring impact.

Development of tools indicating the presence of Posidonia meadows to sea users...

Production of the Mediterranean Posidonia Network website with updated regulations by country.

Management measures and pilot sites Simplify at national level, the administrative procedures for eco-mooring installation initiatives.

Protecting Posidonia banks: encouraging stakeholders to sign the <u>Act4Posidonia</u> charter and clean beaches in a rational manner

Propose virtuous fishing techniques to socio-professionals.

Stakeholder engagement

Creation of Alliance Posidonia FRANCE, a network of public and private players committed to protecting Posidonia.

Encouraging local authorities to bring their WWTPs (Water treatment plant) up to standard

Identify innovative financing opportunities.





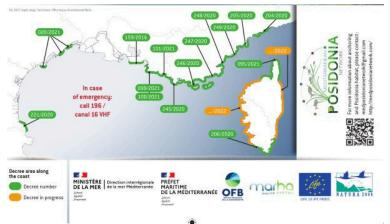
MANAGEMENT MEASURES AND PILOT SITES

DEVELOP ECO-MOORING ZONE AND BAN ANCHORING



REGULATORY FRAMEWORK

2019 REINFORCEMENT OF NATIONAL REGULATIONS
2021 PUBLICATION OF BENCHMARKING ON POSIDONIA
AND ANCHORING PROTECTION





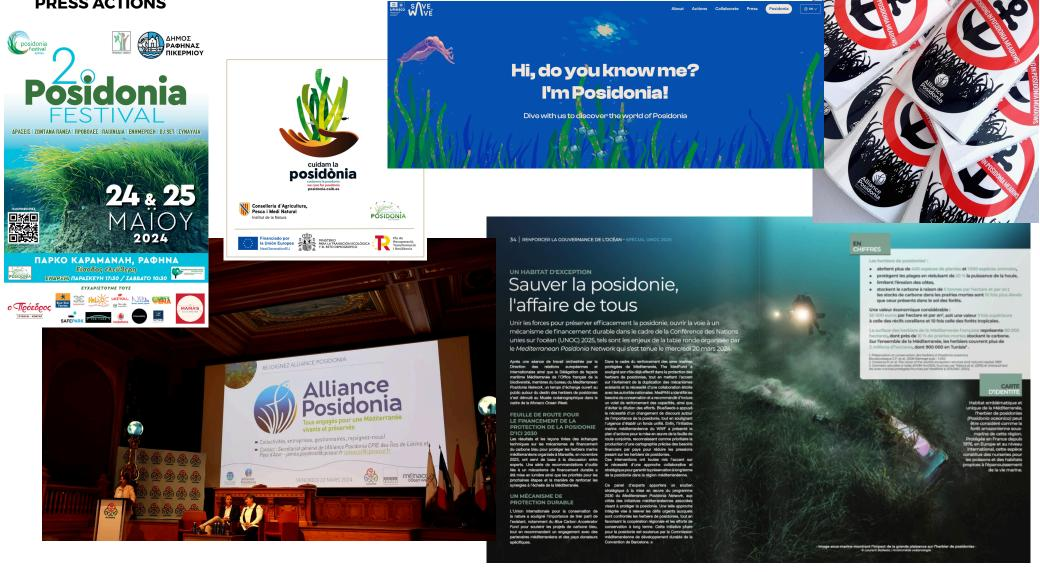
RAISING AWARENESS

2020 WEBSITE WITH UPTADED ANCHORING REGULATIONS BY COUNTRY MPN MOVIE AVAILABLE IN 10 LANGUAGES

2023 MEDIATHEQUE WITH FREE RESOURCES ABOUT POSIDONIA

RAISING AWARENESS ON THE POSIDONIA MEADOWS ANCHORING IMPACT





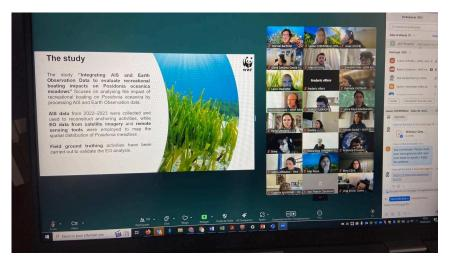
INNOVATION


2023 TYPE OF FINANCIAL NEEDS TO PROTECT POSIDONIA ANALYSED AT THE MED LEVEL > BLUE CARBON SEMINAR 2024 SWOT ANALYSIS OF CURRENT FINANCIAL TOOLS AND INNOVATIVE ONES





WEBINAR SATELLITE-BASED POSIDONIA MAPPING







INNOVATION

MPN GUIDELINES FOR ACTIVE RESTORATION AT MEDITERRANEAN SCALE

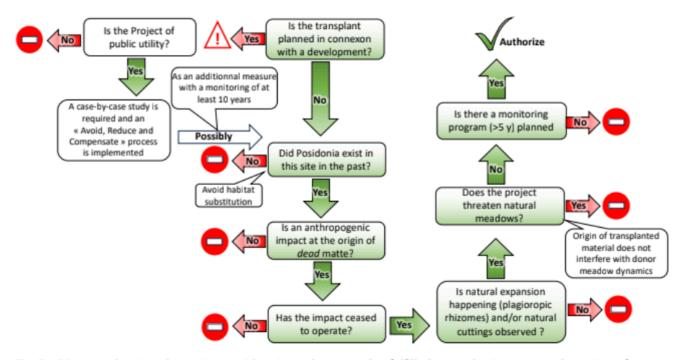


Fig 2.: Diagram showing the main considerations that must be fulfilled to authorize a transplantation of Posidonia.

REMOVING THE PRESSURES AND COMPLEMENTARY PROTECTION (PASSIVE RESTORATION) ARE THE PRIORITIES.

